

"llan Ilan" Eastern ridge







"l'an Ilan" Eastern ridge





# Condominium lot # 50 Agricultural parcel # 19 Cadastral plan number - G-2183225-2020

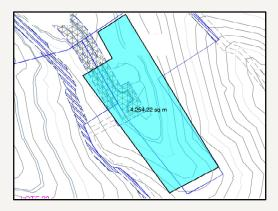
Area: 5,511 m2 (59,298 sqf)

Future condominium lot size - 4,255 m2 (45,783 sqf)

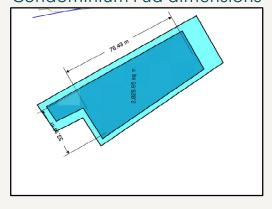
Future buildable pad size (setbacks not included) - 2,826 m2 (30,407 sqf)

(These are estimated areas, which may vary according to the easements, roads, systems, etc).

#### Condominium lot size



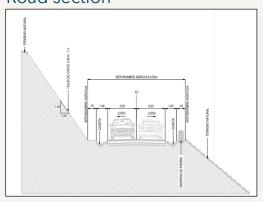
### Condominium Pad dimensions



## Condominium pad size

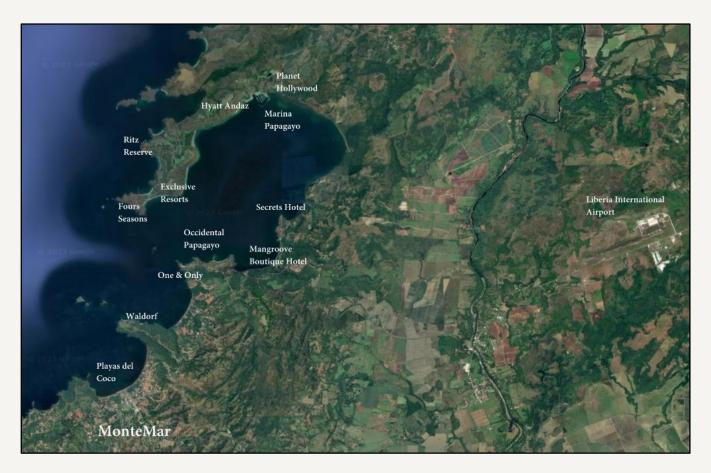


#### Road section



- Estimated Earth Movements Costs: 15,000 USD 0
- Water Availability Assigned
- Electrical Availability Assigned 0
- o Underground mechanical, electrical, and telecom. Utilities
- o Fiber Optics High Speed Internet
- HOA fees at 375 USD
- Time to build after purchase = 4 years

# Location ...



- O 25 minutes from Liberia International Airport
- O 5 Minutes from supermarkets and convenience stores
- O Private and public banking in town
- O Health and dental care clinics
- O Top level schools and education.
- O Restaurants and live bar music throughout
- O Secure living environment
- O Veterinaries available / Pet friendly environment
- O Great community beach life!
- Water availability for 142 taps.
- 3 wells fully concessioned.
- Entrance from Playas del Coco and Nuevo Colon; 3 entries to public road.
- Projected over 12 km of hiking and biking trails to be developed.
- Common area with large kids and private pools, sunset club, restaurant, gym.



REGISTRO INMOBILIARIO SUBDIRECCIÓN CATASTRAL

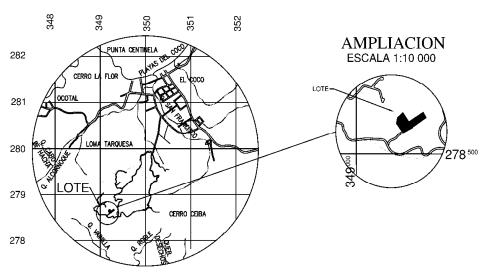
INSCRIPCIÓN No: 5-2183225-2020

Fecha : 18/02/2020 15:17:05 Registrador: RONNY SALAZAR OBANDO 8D7DFE89D7E46BD0790FDD420AA71E4

Catastro Nacional 2019-106472-C 17/02/2020 14:37:32 Reingreso

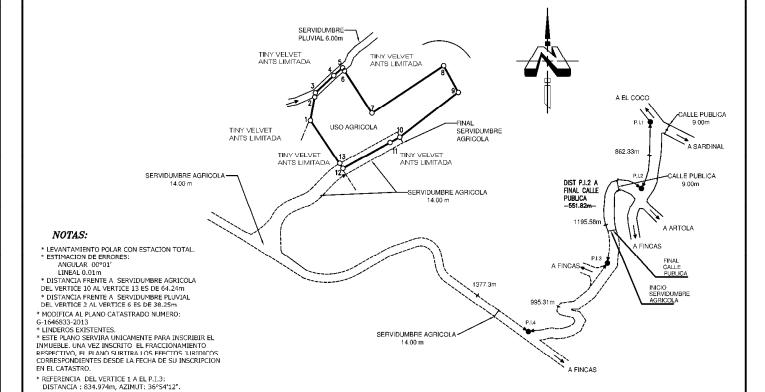


NUMERO DE ENTERO: 35064028-9



DERROTERO				
LINEA	ACIMUT		DISTANCIA	
	٥	1	m.	cm.
1 - 2	10	23	21	58
2 - 3	10	23	3	00
3 - 4	47	24	22	07
4 – 5	49	43	10	18
5 – 6	146	32	3	00
6 - 7	146	32	44	14
7 – 8	57	05	75	70
8 – 9	150	40	26	32
9 - 10	232	58	64	93
10 - 11	241	33	9	76
11 - 12	241	29	47	47
12 - 13	325	27	7	01
13 – 1	325	31	43	76

UBICACION GEOGRAFICA HOJA CARRILLO NORTE ESCALA 1:50 000



AREA :  $5511 m^2$ **PROTOCOLO** 20742 TOMO . FOLIO(S) 080 y 082

SITUADO EN: EL COCO

03° SARDINAL DISTRITO:

CANTON: 05° CARRILLO

PROVINCIA: 05° GUANACASTE

INFORMACION DE REGISTRO PUBLICO ES PARTE DEL FOLIO REAL 5199402-000

AREA SEGUN REGISTRO 951486 m

**ESCALA** 

**FECHA** 1:2000 ABRIL 2018

DANILO HERNANDEZ GARITA TOPOGRAFO ASOCIADO, CARNE T.A 6475



The project everyone is talking about....